Britain's canals. bridges anywhere on among the most ornate the theme park and is near the entrance of footbridge is located

The Grade II listed Manor Theme Park. the site of the Drayton in 1929 and later became house was demolished Minister). The manor (later to become Prime MP Sir Robert Peel Drayton Manor for local constructing nearby Robert Smirke, while celebrated architect Sir built in the 1830s by the style footbridge was This unusual Gothic-Foot Bridge Drayton Turret

tootbridge once stood. aqueduct, a toll house and On the east end of the

Britain's wartime history. remains a reminder of to Burton-on-Trent. It which ran from Tamworth Command Stop Line No. 5 was part of the Western bas f4 - 048f ni fliud saw of the aqueduct a pillbox structure. At the west end it is a Grade II listed 1790 by Thomas Sheasby, between the years 1785 to in Staffordshire. Built Canal over the River Tame carries the Coventry The Tame Aqueduct Tame Aqueduct

12th Century. Church dates from the the grounds of St. Paul's the Wayfarer's Chapel, in sometimes referred to as The Norman Chapel,

.S781 JirqA bnS no Bishop of Worcester consecrated by the the contractor. It was Zonch was chosen as Lilley of Ashby-de-la-Edward Holmes. George the Birmingham architect and 1872 to designs of was built between 1870 by Mr. Farmer. The church laid on 5th October 1870 The foundation stone was Norman Chapel, Dosthill St. Paul's Church and



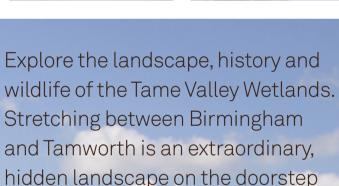


qncks and smews. such as pochards, tufted overwintering wildfowl regionally important for public. The area is already reserves to open to the of RSPB's newest nature Middleton Lakes is one south of Tamworth.

in the Tame Valley, just gravel extraction land developed on reclaimed and woodland. It was reed bed, meadow water, wet grassland, habitats including open and protects a variety of Middleton Lakes provides RSPB Middleton Lakes











Getting here

RSPB Middleton Lakes is not currently serviced by a bus route. Dosthill has a regular bus service (118/119) running each day of the week and bank holidays. More information can be found at www.warwickshire.gov.uk/buses then search for 'Dosthill'

The nearest postcode is B76 2AE and the walk begins at RSPB Middleton Lakes' car park, at the grid reference – SP 19435 98283. Café and toilet facilities can be found at Middleton Hall

RSPB Middleton Lakes car park costs £3 per day (free to RSPB members). Height restriction of 2.1m (6', 11").

This guide is available to download from the website. For more information visit:

tamevalleywetlands.co.uk

- mairies@tamevalleywetlands.co.uk
- Facebook.com/tamevalleywetlands
- @thetamevalley

This walk has been created with assistance from the RSPB and:

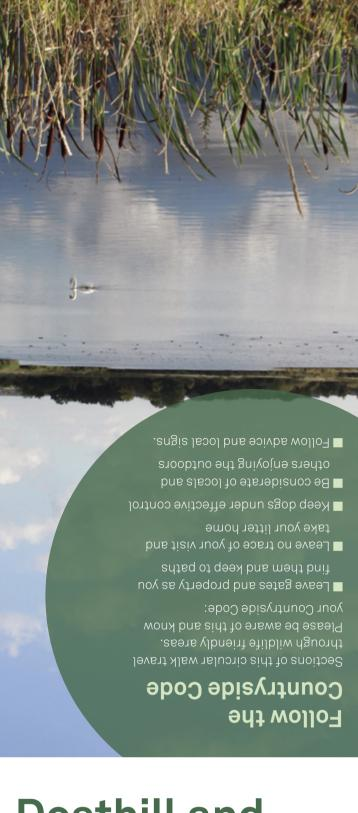
Funding raised by **The National Lottery**



All images © Chris Harris /WWT, unless otherwise stated. Content © Tame Valley Wetlands Landscape Partnership C/O Warwickshire Wildlife Trust








Dosthill and the Lakes

Circular Walk

Hard: 11km / 7 miles







Dosthill & The Lakes Circular walk

Distance: 11km (7 miles)

Allow: 3.5 hours

Landscape and path type: The route uses surfaced footpaths & bridleways through a nature reserve, muddy tracks, hills and steep inclines, tarmacked pavements, roads and towpaths. There are footbridges, steps, slopes, pedestrian and kissing gates and a stile during this walk. Sturdy footwear is recommended.

Map: OS Map 232 Nuneaton & Tamworth, Lichfield & Atherstone.

Dogs: Restricted to public rights of way through the reserve, under close control at all times.

Notice: During adverse weather, the section of this walk through RSPB Middleton Lakes can flood. Please use sound judgement and adhere to any warnings, restrictions or closures in place along the route.

Directions:

(Circular route through countryside)

From the RSPB car park, walk (north east) towards the heronry over a boardwalk and past a viewing screen. Follow the bridleway for 830m, crossing Fisher's Mill Bridge over the Birmingham & Fazeley canal to reach the reserve. There is a permissive route option via the woods avoiding the ford section of the bridleway.

Walk down the short set of steps ahead and turn right, before turning sharply left and reaching the bank of the River Tame in 260m. Follow this track for approximately. another 450m and cross the bridge over the River Tame, walking towards the kissing gate ahead.

Take the surfaced track to the left then follow the way marking posts to the left again, over a stile. Walk along this track, over a section of board walk then into a wooded area. Continue along the track ahead and bear slightly left walking further into the woods, reaching a gate in 250 m.

Turn right and follow 4the way marked route through the disused Dosthill Quarry along the steep paths. Take some time to enjoy the views behind of the Tame Valley. In 300m you will see a metal fence ahead, follow the track to the left, bearing right at the bottom of the slope then descending more steeply and bearing right again into the car park for Dosthill Quarry diving centre, reaching Wigford Road in 340m.

Turn left down Wigford Road, again enjoying the views of the Tame Valley to the left. In 370m walk along the finger posted path through the housing estate and shortly reaching Orchard Close after 180m, bearing left through a short alley towards a kissing gate and onto arable farm land. Walk down the hill across the field into Dosthill Park. Take the way marked route ahead, up the hill through the park down a long path, exiting onto Belvoir in 600m. Continue walking ahead along the cycle route, keeping the River Tame on your left reaching Watling Street in 830m.

Key ☆

Walk highlight

Refreshments

Parking
Toilets

i Information

Open water

the Kettlebrook Barn

Immediately turn left

Bridge (no.75) in 360m.

after crossing the canal

then left again, through

a barrier onto the canal

towpath.

Dosthill (Circular route)

Buildings

◆◆◆The Tame Way (River route)

◆◆◆The Tame Way (Canal route)

2 Route point

Road

Footpath
Bridleway

Track

Train track

Cross Watling Street Turn right and follow Oonto Mount Pleasant I the towpath reaching and follow the blue the Tame Aqueduct in 460m. Continue along the pedestrian signs. Turn right onto New Street leading towpath, passing beneath to Parkfield Crescent. Go bridges 76 & 77, until you past Birchfield Close on reach Fazeley Junction. your left and follow the Turn and use bridge 77 blue pedestrian sign to to cross over the canal, the left towards Peelers joining the towpath along the Birmingham Way. Cross the road, again & Fazeley Canal. following the blue signs to the left and sighting the Coventry Canal on your left in 250m. Follow the canal ahead onto the unnamed road, then cross

Walk south along the towpath, passing beneath three bridges (Watling Street Bridge, Tolson's Footbridge and Coleshill Road Bridge), reaching Drayton Turret Bridge in 1.3 km. Carry on along the towpath to reach Fisher's Mill Bridge in 2km. Walk over the bridge and retrace your route back to the car park and the end of the walk.

